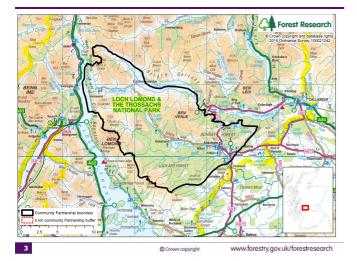




- * Partnership project established in 2015, led by SEPA
- * Applying an ecosystems approach to identify natural water and land management solutions in an attempt to reduce flooding and improve ecosystem service delivery
- * Improve joined up thinking and delivery
- * Co-development of plans with the community to ensure these meet local aspirations as well as Scottish Government goals
- * Use this as a demonstration project to develop best practice guidelines

www.forestry.gov.uk/forestresearch







Mapping cultural values



Calling all residents, businesses, visitors & landowners in Aberfoyle, Kinlochard, Stronachlachar & Inversnaid

Drop into the community launch event & get involved inmunity film premiere, interactive workshops & refreshment Eventone welcomed

Community Launch Event 育集++*** CA SEPボ (Anner translation):

- * Forest Research are working on gathering data on ecosystems (types & conditions), what management is already happening or planned, and what benefits people derive from the landscape
- * With this information we will be developing opportunity maps that identify potential locations for action
- * We have detailed maps that predict the delivery of some services e.g. carbon and timber, but how do we collect important local information & measure cultural ecosystem services?

Community events



Forest Research Stakeholder interviews



9

* Forest Research are working on gathering data on ecosystems (types & condition), what management is already happening or planned, and what benefits people derive from the landscape
* With this information we will be developing opportunity maps that identify

potential locations for action We have detailed maps that predict the delivery of some services e.g. carbon and timber, but how do we collect important local information & measure cultural

www.forestry.gov.uk/forestresearch

www.forestry.gov.uk/forestresearch

ecosystem services?

Interviews

Community events

Questionnaire

Strathard: a landscape to live, work and play

Forest Research

ecosystem services? Community events

Interviews

* Forest Research are working on

people derive from the landscape
* With this information we will be

gathering data on ecosystems (types & condition), what management is already

happening or planned, and what benefits

developing opportunity maps that identify potential locations for action

We have detailed maps that predict the

delivery of some services e.g. carbon and

timber, but how do we collect important

local information & measure cultural

Online questionnaire

www.forestry.gov.uk/forestresearch

Questionnaire Forest Research

Forest Research

pGIS



- * Forest Research are working on gathering data on ecosystems (types & conditions), what management is already happening or planned, and what benefits people derive from the landscape
- * With this information we will be developing opportunity maps that identify potential locations for action
- We have detailed maps that predict the delivery of some services e.g. carbon and timber, but how do we collect important local information & measure cultural ecosystem services?

Community events Online questionnaire Interviews pGIS

www.forestry.gov.uk/forestresearch







- * Online pGIS tool
- * Designed to be 'place' based rather than space based
- A 'spraycan' allows users to map fuzzy areas rather than outline specific locations
- * Collects information about the spray dot locations & the user
- * Has been 'set loose in the wild' to uncover its applicability and limitations



12

10

www.forestry.gov.uk/forestresearch Crown copyright

Forest Research

Map-me for Strathard



Asked the users to spray on locations...

- * Where they enjoy the sights, sounds or smells (sensory)
- * Where they carry out recreational activities
- * That contribute to their general well-being
- * Where they would like to see improvements
- * That they valued for other reasons

http://map-me.org/sites/FRSTest

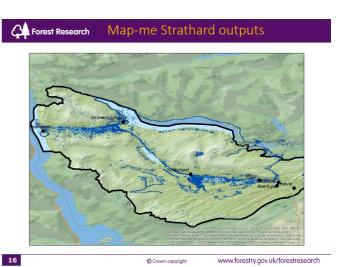
13

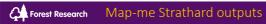
Crown copyright

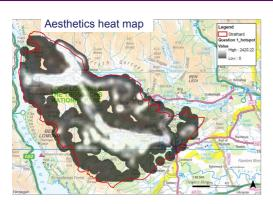
www.forestry.gov.uk/forestresearch



* Don't change your questions half way through a survey! * Include detailed fairly instructions and a practice page (but this doesn't mean people read them!) & consider events where you can be available to guide people * Think about the wording of your questions carefully * Keep extra copies of your survey – one to send out, one for people to practice on/demonstrations, and one back up copy * Common survey tips – need to advertise it & get the length of it right to encourage participation and well-considered answers







Forest Research Map-me Strathard outputs



www.forestry.gov.uk/forestresearch

18

Forest Research Map-me Strathard outputs



19 www.forestry.gov.uk/forestresearch

