### Mapping the lived environment

Participatory GIS for landscape and seascape

> The use of pGIS in the Shetland Islands Marine Spatial Plan and **Coastal Character Assessment**





NAFC Marine Centre

#### **NAFC Marine Centre**

- Part of the UHI network
- Variety of projects
- · Stakeholder engagement


### Shetland Islands' Marine Spatial Plan

**Formal Recreation** 



www.nafc.ac.uk

www.nafc.ac.uk



### Shetland Islands' Marine Spatial Plan

- In its fourth edition
- · Supplementary Guidance
- Regional Marine Partnership



### How the information was gathered

- Questionnaires sent to clubs
- · Shetland Islands' Council
- Official race routes



NAFC Marine Centre University of the Highlands and Islands

#### Final Result

- 100% response rate
- Survey kept short
- Information is updated

www.nafc.ac.uk



Pg 117, SIMSP NAFC Marine Centre



#### Questions for you

- •Is it a complete picture?
- •Is there information that should be included/excluded?
- •Can you see where this approach would be beneficial to your own work?

www.nafc.ac.u

# Shetland Coastal Character Assessment

Informal Recreation



www.nafc.ac.uk



## An approach to seascape character assessmen Natural England 201 NAFC Marine Centre

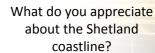
### Coastal/ Seascape Character Assessment

- New Assessment Method
- Closely related to LCAs (Landscape Character Assessments)
- Some guidance from Natural England, SNH guidance to be published shortly

www.nafc.ac.uk






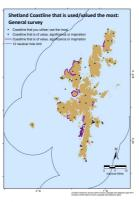


- Limited response
- Good indication of groups thoughts
- Is it more important to ask Where?

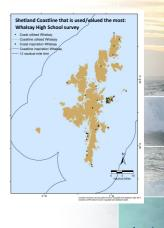
www.nafc.ac.u











www.nafc.ac.uk







NAFC Marine Centre

#### What can it be used for?

- Marine planning policies
- Access routes
- Promoting outdoor recreation
- Safeguarding informal recreation





### Successful ways to gather pGIS

- Use local events/ press
- Choose medium and times to suit target audience
- Tailor questions
- Keep it short and sweet

www.nafc.ac.uk



NAFC Marine Centre

### What are the Strengths and Weaknesses of pGIS?



### Thank you, Any Questions?

charlotte.slater@uhi.ac.uk

Shetland Island's Spatial Marine Plan and the Shetland Seascape Character Assessment are funded by Marine Scotland and NAFC Marine Centre UHI





www.nafc.ac.uk